

Public Health sattle & King County Recreation & Public Health BURIEN TUKWILA Renton

#### **Burien** Discover it Today!

Since its incorporation as a city in 1993, Burien has been busy defining and redesigning itself as a vibrant King County city. A 100-year-old community with a rich heritage, its citizens value the city as a friendly community with well-established neighborhoods and a small-town atmosphere, with thriving business sive and active recreation. areas including ethnic restaurants, bed and breakfasts, and an Seahurst Park, a beautiattractive, customer-friendly city center. Located on Puget Sound ful 169-acre park with and just south of Seattle, Burien is a beautiful city that offers spectacular views and places to walk.

Burien's unique combination of parks, recreation, and cultural opportunities and facilities makes it a community where more and more people choose to live, work and play. Home to over 31,000 people of diverse cultures, Burien retains the friendly atmosphere of a small town. Residents are connected to the community, and friends and business associates gather at small cafes or delis to discuss local events. Many business owners are on a first-name basis with their customers. This feeling of connection makes Burien an attractive place to visit, work, live and raise a family. Located twenty

minutes from downtown Seattle and ten

minutes from Sea-Tac Airport, Burien

provides easy access to a wide range



of cultural, recreational and shopping amenities, as well as major transportation facilities. With over six miles of Puget Sound waterfront and over 300 acres of parks teams a place to play. Burien Community Center Park is home and open space, it also maintains a strong commitment to the environment and quality of life opportunities.

An active arts community and a variety of special events make Burien a great place to live, work and do business. Whether you are resident, passing through, or stopping by to visit, you will discover why Burien is a city that holds many wonderful places to go and things to do just waiting to be discovered. Offering a diverse array of cuisine in the area, Burien's many restaurants are exceptional. Burien also offers a wide variety of arts and entertainment, festivals and events. Take in a performance at Highline Performing ful recreational opportunities for people Arts Center, Burien Little Theater, or enjoy one of many outdoor concerts at Lake Burien School Memorial Park in the summer

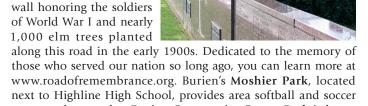


Burien's summer Farmers Market and other community events are held in Town Square Park. In June, Burien citizens gather to celebrate the Strawberry Festival at Burien Community Center Park, and the city marks the olidays with several events

Burien's parks, open space and trails include several regional public space amenities for pas-

nearly a mile of Puget Sound waterfront and several miles of gravel trails, is Burien's most popular park. With striking views of Puget Sound and the Olympic Mountains drawing thousands of visitors each year, the park is considered by many to be Burien's most beautiful natural space and is one of the largest regional parks on Puget Sound. Its natural beach is a favorite for marine environment and beach

In contrast, Des Moines Memorial Park is considered by many to be the smallest park in King County.Located on Des Moines Memorial Way it is the location of a memorial wall honoring the soldiers of World War I and nearly 1,000 elm trees planted



to an award-winning skatepark that is the focus of youthful energy and daring-do 📱 throughout the year. Eagle Landing Park, with its gravel trail and staircase that leads to a pristine beach, provides exercise walkers and naturalists an opportunity to discover the unique environment of this area.

Burien offers a great quality of life, a strong sense of community, and wonderof all ages. Burien—Discover it today!


www.burienwa.gov

PARKS AND RECREATION

www.burienparks.net

CITY HALL

DEPARTMENT



# CITY OF BURIEN INFORMATION 15811 Ambaum Boulevard SW, Suite C

## **SEATAC** The Hospitality City

SeaTac is a young city with a small town atmosphere, where residents take pride in attractive neighborhoods, well-maintained parks, and plentiful views of Mount Rainier. Only fifteen minutes acres of developed park space. Fea from Seattle, SeaTac is located at the crossroads of the region's most important transportation links. Home to more than 25,000 ball fields, outdoor basketball residents, the connection between SeaTac and the global commu- playground equipment, and an nity is growing stronger every day. More and more people from 18-hole disc golf course. Grandaround the world are choosing to make SeaTac their home.

SeaTac prides itself on the open space and recreational prosouth end of the City, is home to a grams provided for its citizens. There are currently eight parks in the city offering a wide vari-

ety of recreational activities. Angle Lake Park, a vibrant 10-acre waterfront park with towering fir trees, is a favorite destination for swimming picnicking, fishing, and enjoying the spectacular view of Mount Rainier. Each summer cultural opportunities are offered on a grassy slope of the park. Music in the Park



Concerts Series and Theatre in the Park performances are highlighted on a beautifully designed performing stage with Angle Lake as the backdrop. SeaTac is truly an inter-

national city. Citizens and local businesses can celebrate the cultural diversity of the community by participating in the International Festival. The festival is held the last full weekend in June each year a Angle Lake Park.

Valley Ridge Park, a 21-acre park located in the center of the City, is a popular spot for sports enthusiasts. Recreational opportunities abound including baseball/softball, soccer, tennis, hockey, basketball, and a half-mile lighted walking path. The children's play equipment features areas for both school-age and preschool kids, allowing them both age appropriate play opportunities. Skateboarders show their moves on 6,600 square feet of obstacles in the lighted skate park. A very popular event that takes place each June is the "Under the Lights" nighttime skateboard competition where skateboarders come to show their stuff.





### The largest park in the o North SeaTac Park, includes 165 tures include paved walking trails view Park, a 37-acre park at the

regional off-leash dog area. The city offers two community centers. SeaTac Community Center, a 26,000-square-foot facility, offers a wide range of activities for all ages. Valley Ridge Community Center, an 1,800-square-foot facility is home to the preschool program and teen center.

One of SeaTac's best-kept secrets is the Highline SeaTac Botanical Garden. The garden features 10.5 acres of display gardens, woodlands, trails and water features. Adjacent to the botanical garden is the Japanese Garden which is a tranquil gem with artistic, cultura and historical significance.

SeaTac is not only the gateway for visitors to the Pacific Northwest, it is also a great place to live, work and play.





CITY HALL 4800 South 188th Street 206-973-4800

PARKS AND RECREATION 13735 24th Avenue South 206-973-4680



#### Tukwila It Starts in Parks

Tukwila has been a place for people to gather for hundreds of and gathering places. years. Even before Tukwila incorporated as a city, the Duwamish There is always some-Tribe named the area Tukwila which means "valley where the thing happening for hazelnuts grow." Since those early days, Tukwila has continued to be a gathering spot. With its easy access to downtown Seattle, Sea-Tac Airport, the Tukwila Sounder commuter rail and Amtrak station, two interstate highways, Tukwila has grown to become a its gym, skateboard park, meeting rooms, fitness equipment powerful engine for the regional economy. Today, Tukwila hosts classes and activities. In Tukwila you will discover a beautiover 2,000 businesses with more than 40,000 employees working ful park system with scenic picnic spots, playgrounds, trails in retail, manufacturing, finance, technology and tourism.



beautiful Green River. Tukwila is also a fabulous place to live. Just ask one of our the Tukwila Days Festival with activities that include sports. 17,900 residents. The heart and soul of this diverse community is the people who live in Tukwila's neighborhoods and enjoy its parks




people of all ages at the award-winning Tukwila



Community Center with for walking and biking, a 25-yard swimming pool and an





house and restaurant.



art, games, crafts, food and a parade.

In 2008 Tukwila will celebrate its centennial and we hope you'll celebrate with us. So when you're thinking of a location to start a business, hold a meeting, gather your family, shop 'til you drop, or if you just want a great place to live, think Tukwila!

#### CITY OF TUKWILA INFORMATION

www.ci.tukwila.wa.us

CITY HALL 6200 Southcenter Boulevard 206-433-1800

PARKS AND RECREATION 12424 42nd Avenue South 206-768-2822



## **RENTON** A Place to Be!

Located on the south shore of Lake Washington, Renton is a city offering spectacular views of the Olympics, Cascades, and Mount Rainier. The Cedar River and trail, which run through the heart of downtown, also offer an abundance of natural beauty. Renton offers a unique quality of life, a strong sense of community, and excellent recreational opportunities for everyone.

Renton boasts an extensive park, open space, and urban trails system that consists of 27 developed parks, the Maplewood Golf Course (an 18-hole, 190-acre, public golf course), 12.5 miles of trails that include a paved 4.5 mile trail along the Cedar River, and 732 acres of public open space for passive and active recreation.

Gene Coulon Memorial Beach Park, a beautiful 55-acre Lake Washington waterfront, is the most popular City Park with 1.5 million visitors each year. The park was rated by The Seattle Times as one of the top five parks in the Seattle area for children.





Veteran's Memorial Park is showcased Coulon Memorial Beach next to the History Museum and provides an Park in the summer. excellent opportunity to honor and reflect on those who have served our nation. Skateboarders find Liberty Park Skate

Park both fun and challenging, offering 8,400 square feet of obstacles for varying degrees of 🚪 ability. Another popular 🕻 recreational opportunity s the city-operated Henry



zens gather to celebrate two major festivals -the Fourth 👔 of July at Gene Coulon Memorial Beach Park, and Renton River Days located in iberty Park.





There are many wonderful things to do in Renton. Whether you enjoy dining in great restaurants, world-class parks for recreation, or unique places to shop—Renton has it all! Renton also offers a diverse array of arts and entertainment, festivals, and events. Take in a performance at Carco Theatre, Renton Civic Theater, Renton IKEA Performing Arts Center, or enjoy one of many outdoor concerts at Gene

Renton is simply a great place to be! Whether you live here or are visiting, you will discover why Renton is a city that captures your



CITY OF RENTON INFORMATION www.rentonwa.gov

CITY HALL 1055 South Grady Way 425-430-6400 COMMUNITY SERVICES DEPARTMENT 425-430-6600



Interurban Trail

Soos Creek Park & Trail

### Park Facilities & Activities Selected Area Parks

			Size	Picnic area	Play area	Restrooms	Facility ren	Outdoor sta Beach	Swimming	Public dock	Canoe/kaya	Baseball/so	Basketball	FOOTDAIL	Tennis	Skate park	BMX track	Climbing st	Disc golf	Walking/hiki trail access	Bicycling trai access	Gardens	Natural are Off-leash d
Park Name	Address	Map Grid	(acres)	Ρi	Pl	Re	На	O &	S	Pı	Ö	B	B2	Sc	Te	Sk	BI	O I		T X	Bi	<u>ت</u> ق	ž O
Burien																							
Burien Community Center & Park	425 SW 144th St	E9	4.8	•		•	•					•	•			•							
Chelsea Park	839 SW 136th St	E8	3.0	•	•	•						•		•						•		4	4
Eagle Landing Park	14641 25th Ave SW	C10	6.2					•												•			$\perp$
Moshier Art Center & Park	430 S 156th St	G11	15			•						•	•	•									
Salmon Creek Ravine	Shorewood Dr SW & SW 126th St	D6	88									ι	unde	evelo	ped								
Seahurst Park (Ed Munro)	140th Ave SW & 16th Ave SW	D8	185	•	•	•		•									Щ			•		4	
C. Th																							
SEATAC	101007	***																					
Angle Lake Park	19408 International Boulevard	J16	10.5	•	•	•	•	• •	•	•													•
Des Moines Creek Park	2151 S 200th St	I17-H18	96														_	4		•	•	•	,
Grandview Park	3600 S 228th St	K20	37			•																	•
North SeaTac Park	2001 S 128th St	Н8	165	•	•	•	•					•	•	•				•	•	•	•	•	,
Sunset Playfields	13659 18th Ave S	H9	18			•						•		•	•		•						$\perp$
Valley Ridge Park	4644 S 188th St	L15	21		•	•	•					•	•	•	•	•				•			
Th																							
Tukwila	12424 42 1 1 4 . 6	1.7	10																				
Tukwila Community Center	12424 42nd Ave S	L7	12	•	•								•	•		•				•	•		
Crystal Springs Park	15832 51st Ave S	L11	11		•	•							•		•			•	_	•			
Crestview Park	16200 42nd Ave S	K12	7.5	•	•	•	•						•							•			
Starfire Sports/Fort Dent Park	14800 Starfire Way	N10	54	•	•	•						•		•			_			•	•	4	4
Joseph Foster Memorial Park	13919 53rd Ave S	L8	7.0	•	•		•						•	•			_			•			_
Tukwila Park	15460 65th Ave S	N11	6.5	•	•	•	•					•	•		•		4	•		•		4	
RENTON																							
Cedar River Park	1717 Maple Valley Highway	R8	23			•	•		•			•									•		
Community Center, Aquatic Center, Thea	ater	Ko	23																				
Cedar River Trail Park	1060 N Nishiwaki Lane	V10	24	•	•	•	•				•									•	•		
Gene Coulon Memorial Beach Park	1201 Lake Washington Blvd N	S6	55	•	•	•	•	•	•	•	•				•			•	,	•			
Liberty Park	Bronson Way N & Houser Way N	S8	12	•	•	•	•					•	•		•	•					•		
Piazza-Downtown Park	233 Burnett Ave S	R8	0.8																				
Veterans Memorial Park	523 S 3rd St / 232 South Main St	S9	0.2																				
King County																							
Green River Trail		3H-20L				•														•	•		
Intonumber Tue!1		10NI 200																		1 . 7			

10N-20O

11W-20W **700** • • •

#### KING COUNTY PARKS

King County Parks are places we go to spend time with our families, slow down, and feel the grass beneath our feet. The over 180 sites in our system include hiking trails, large open meadows for picnics and events, multi-use parks with ballfields, rural and neighborhood parks, and much more. The King County Parks System also has one of the best trail systems in the nation with over 175 miles of trails for hiking, biking and walking. Our trail network spans from Bothell to Auburn, and from Seattle to Snoqualmie. If you're looking for alternate ways to get around town, enjoy nature, or live a healthier lifestyle check out King County's regional and hiking trails.

King County Parks Your Big Backyard

#### To Market, To Market

Puget Sound Fresh is a program that encourages consumers, wholesalers, retailers, and restaurants to seek out and purchase locally-grown products. The Burien-SeaTac-Tukwila-Renton area hosts many farmers markets that feature local produce and other goods. Look for this symbol on the map: 👩



#### THE MAP GUIDE

This map guide was designed and created by the Client Services Group of the King County GIS Center from content provided by the King County Parks and Recreation Division, and the cities of Burien, SeaTac, Tukwila, and Renton. The basemap information was derived from the King County GIS data library, much of which is available for sale on a standard-issue DVD, or by custom order. For information on GIS data sales, custom mapping, or other GIS services, visit www.metrokc.gov/gis/services or call 206-296-4431.

> King County GIS CENTER

# **King County**

© 2007 King County, Washington